
PARKS VISION 2030

Public Meetings November 8 and 10, 2021


STRATEGIC SYSTEM MASTER PLAN UPDATE

Continuing the Legacy



Agenda

- About Maricopa County Parks
- Brief History of System Park Plans
- Parks Vision 2030
- Outreach Efforts
- Preliminary Key Findings
- Next Steps









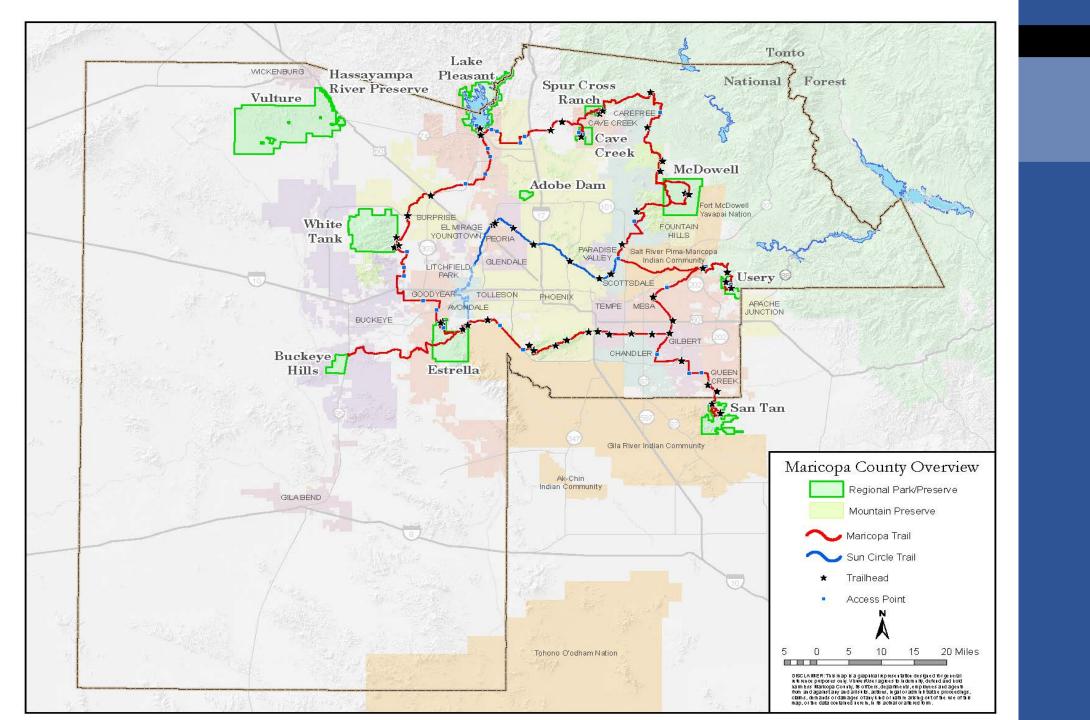
One of the largest regional park systems in the country with over 122,000 acres.

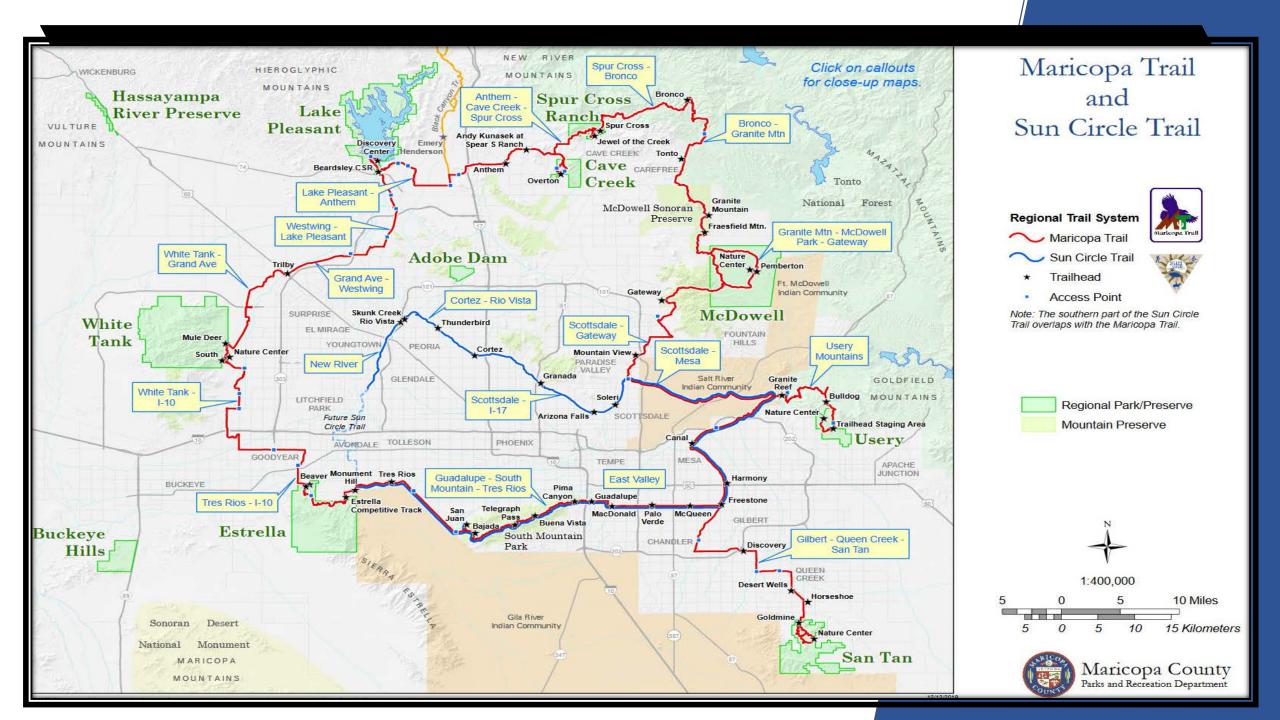
12 regional parks including:

- mountain parks
- the region's largest lake
- conservation areas
- education center
- major concession areas
- a new regional park under development

Outdoor recreation opportunities:

- campgrounds
- nature centers
- fishing and boating
- hundreds of miles of trails
- wildlife viewing
- and much more!





Fall 2021 Top 3 Maricopa County Parks to Visit Video

https://youtu.be/jrxIL7KsPqk



System Master Plan History

• 1965 Maricopa County Regional Parks System Plan

- 1953 First large regional park Estrella Mountain
- 1965 First regional park system plan adopted
- Focus on large, unspoiled preserves removed from the urban area
- Offer a retreat from urban areas
- Activities are passive in nature

2009 Strategic Systems Master Plan

- Internal operations including operations, maintenance and finances
- Community needs and programs
- Assessment of land and facilities
- Implementation strategies were defined






2009 - MISSION & VISION








VISION: Our vision is to connect people with nature through regional parks, trails and programs, inspire an appreciation for the Sonoran desert beauty and natural open spaces, and create life-long positive memories.



MISSION: Our mission, through responsible stewardship, is to provide the quality parks, trails, programs, services and experiences that energize visitors and create life-long users and advocates.

MARICOPA COUNTY COMPREHENSIVE PLAN - VISION 2030

- Maricopa County is required to prepare a comprehensive plan.
- This plan covers a variety of topics that are important to this region's future, including land use, transportation, environment, economic growth, areas of future growth, open space, water resources, energy, and fiscal impacts.
- The latest county comprehensive plan is known as Vision 2030.
- Main relevant elements for Parks Vision 2030:
 - Open Space
 - Transportation
 - Land Use
 - Economic Growth
 - Environment



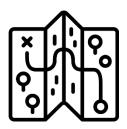
PARKS VISION 2030 IMPORTANCE OF A PARK SYSTEM MASTER PLAN



Planning That Protects and Conserves High Quality Natural Desert Places



Planning That Promotes Transparency, Engagement and Partnerships



Planning That
Connects People and
Nature Through
Outdoor Recreation
Opportunities

GREAT PARK SYSTEMS...





- Provide economic development
 opportunities by promoting tourism to the area
- Are guided by a compelling vision that supports the mission, guides management strategies, and <u>aligns with the vision and</u> <u>direction of the region</u>



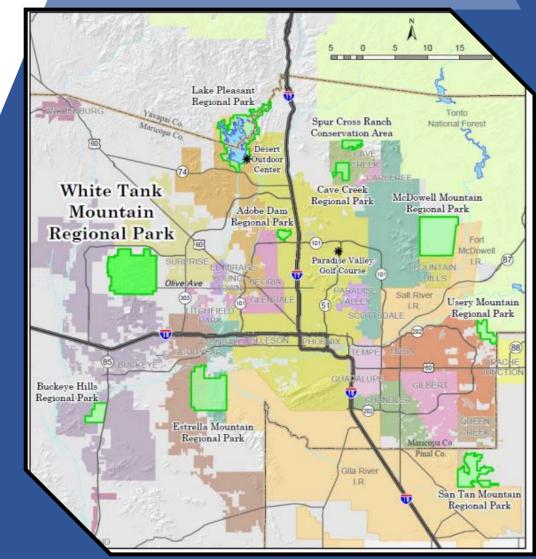






PARKS VISION 2030 STRATEGIC SYSTEMS MASTER PLAN

- Focus on a larger regional system
- 10-to-50-year horizon
- Addresses growth, development pressures
- Identifies opportunities for new parkland, buffers to existing parks, expanded partnerships
- Address regional scale conservation measures to sustain a system of connected landscapes - "Continue the Legacy"



WHAT WE KNOW

- Parks are an "Essential Service"!
- 98% of Arizona residents say <u>"parks, preserves, forests and open spaces"</u> are important to them.
- Protecting air, water, land and wildlife are among Arizonan's top priorities for future action.
- 92% of Arizona residents say <u>"preserving and protecting Arizona's rivers, natural areas and wildlife"</u> is important to them.
- 59% of Arizona residents participate in <u>outdoor recreation each year.</u>
- Maricopa County is the fastest growing county in the U.S. for the last four years.
- By 2040 the region's population could top 6.5 million and vast acres of development will be needed to support the new population.
- Outdoor Recreation is among the State's largest economic sectors with annual spending exceeding \$21 Billion.
- For every dollar invested in Maricopa County Parks, the <u>regional economic</u> benefit is \$4.85.







REASONS FOR VISITING

Maricopa County Park visitors rank their Satisfaction as "Extremely High".

TOP FIVE REASONS/MOTIVES



1. Observe the scenic beauty



4. Improve my physical health



2. Enjoy physical exercise



5. Relax



3. Experience the open space

"Hiking #1 Activity"

PLAN ELEMENTS

Balancing People and Place



COMMUNITY HEALTH AND WELL-BEING



PRESERVING REGIONAL NATURAL HERITAGE

PEOPLE



QUALITY OF LIFE, AND THE NEW ECONOMY QUALITY
REGIONAL
SYSTEM OF
PARKS, OPEN
SPACES, AND
TRAILS

SUSTAINING AND MAINTAINING PARK RESOURCES

PLACE



EXCEPTIONAL VISITOR EXPERIENCES



Maricopa County
Parks and Recreation Department
www.maricopacountyparks.net

PARKS VISION 2030 TIMELINE

2019

- Maricopa County Parks Visitor Study
- Economic Impact Study
- Staff and Volunteers Outreach

2020

Executive Team Outreach

2021

- Executive Team Outreach
- Staff Outreach
- Stakeholders Outreach

Maricopa County Parks and Recreation Department 2018-2019 Visitor Study



Megha Budruk, Ph.D., Project Investigator

Marena Sampson, Graduate Research Assistant



FOCUS GROUPS BY REGION

Northwest Region

Agencies/Org. Cities

White Tank Mtn Wickenburg Surprise Conservancy

Peoria BLM Glendale USFS El Mirage **BOR** CAP Youngtown **AGFD** Buckeye

State Land

Southwest Region

Cities Agencies/Org.

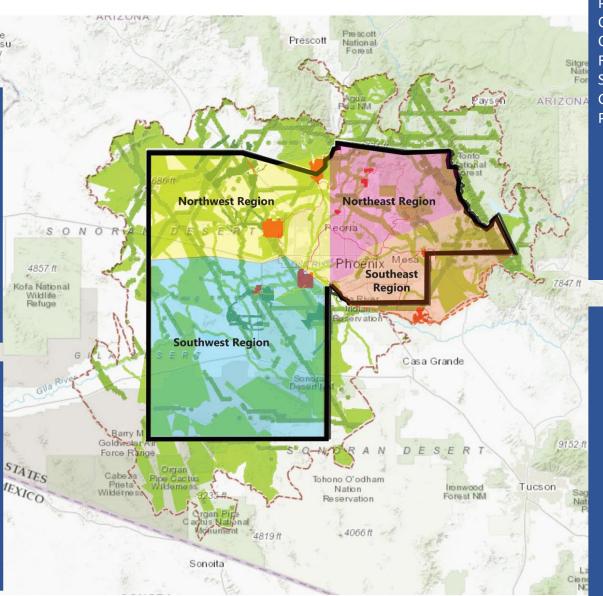
Buckeye Gila River Indian Goodyear Community

Tohono O'odham Avondale

Litchfield Park Nation Gila Bend NPS BLM Tolleson

AGFD

State Land



Northeast Region

Cities

Phoenix Carefree Cave Creek **Fountain Hills** Scottsdale Guadalupe Paradise Valley

Agencies/Org. Ft McDowell Indian Community Salt River Indian Community Yavapai County McDowell Sonoran

USFS NPS BOR CAP SRP **AGFD** State Land

Conservancy

Southeast Region

Cities

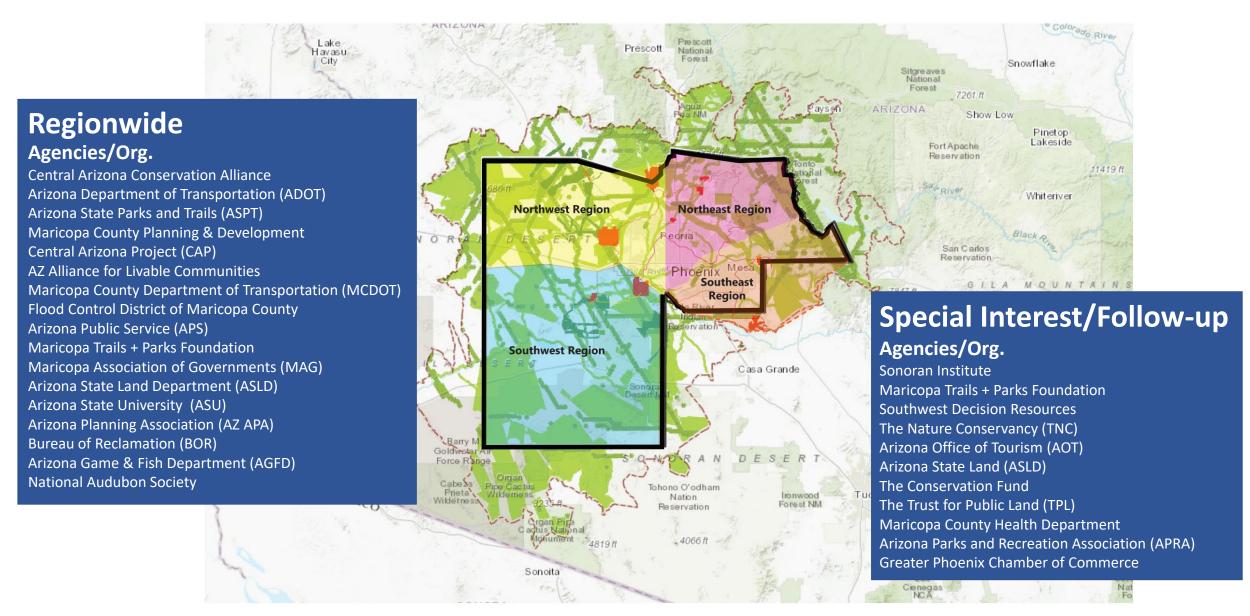
Phoenix Mesa Gilbert **Queen Creek Apache Junction** Tempe Chandler

Agencies/Org.

Ft McDowell Indian Community **Pinal County** Gila River Indian Community **USFS BOR**

CAP SRP **AGFD** State Land

REGIONWIDE AND SPECIAL INTEREST



- 1. Improving Existing Regional Parks
 - Trail Connections to Regional Parks
 - Edge pressures on regional parks and open space
 - Additional Access Points

- 2. Responding to Population Growth and Increased Visitation
 - Future Regional Park Areas for Expansion
 - Identifying/Acquiring Lands for Future Regional Open Space
 - Epic Outdoor Adventures



- 3. Improving Regional Connectivity for Wildlife and People
 - Regional Recreation Connectivity
 - Wildlife Connectivity
 - Trails throughout the Region
 - Maricopa Trail
 - River Corridors







- 4. Addressing Priority Concerns & Challenges
 - Urban Interface Areas
 - Increased Use
 - Organization Resources
 - Development Impacts
 - Land Ownership
 - Priorities of Organization Missions
 - Environmental Stewardship and Public Knowledge on Conservation
 - Community Preferences
 - Inclusion and Equity
 - Funding







5. Improving Communication, Collaboration and Coordination

- Working Group Development on Partnerships & Funding
- Focus on Community Health and Wellbeing
- Creating Mechanism to Sustain a System of Parks, Trails and Open Spaces



FINDINGS AND RECOMMENDATIONS COMMUNITY HEALTH AND WELL-BEING

- Spending time outdoors is important for physical health and mental well-being.
- Visitors come to the parks for their scenic beauty, passive recreation, and hiking.
- Parks are seeing an increase in visitation.
- An emerging trend, visitors are seeking challenging mountain biking, hiking, and obstacle courses to increase health and endurance.





FINDINGS AND RECOMMENDATIONS REINVEST, PROTECT & CONTINUE TO IMPROVE OUR EXISTING PARK SYSTEM


- The success of the park system is to continually invest in facilities, resources, and quality programming.
- Additional park access points and trail connections are desired but should be balanced with protection of wildlife and conservation.
- Updating the individual park master plans is important to meet visitor and community needs.





FINDINGS AND RECOMMENDATIONS ACQUIRE AND MANAGE NEW PARKS AND OPEN SPACE LANDS

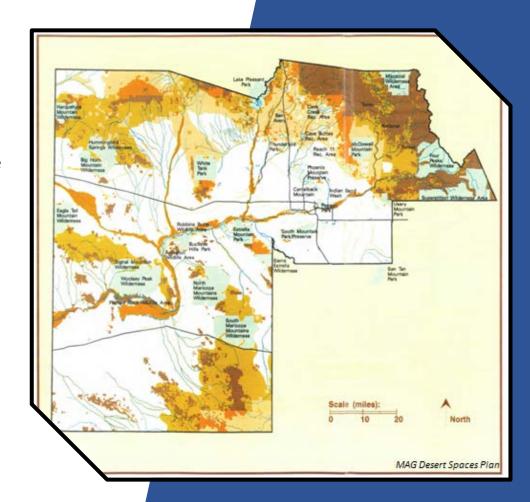
- Acquiring new parks and open space ahead of development is important to protect sustainable ecosystems and wildlife corridors.
- New park lands provide future recreational needs for a rapidly growing community.
- Major river corridors present a unique opportunity to provide connected open spaces to underserved communities.





FINDINGS AND RECOMMENDATIONS LEADERSHIP IN CONSERVATION & PRESERVATION

- Maricopa County Parks is in a unique position to identify and lead a regional park and open space system.
- Partnering with Federal and State land managers provide opportunities to protect natural areas while managing a variety of outdoor recreation opportunities.
- Opportunity through Maricopa Association of Governments (MAG) to help with protecting open space and wildlife corridors as well as river corridor restoration by facilitating agreements and partnerships with various cities and towns.



FINDINGS AND RECOMMENDATIONS SUSTAINABLE FUNDING

- Sustainable funding is a primary concern in maintaining a high-quality park experience.
- Existing funding may not provide adequate or timely funding to complete park master plans in keeping pace with visitor demand.
- Bonds, grants, and other types of public funding will be necessary to acquire, protect and develop future parks and open space.
- Evaluate existing County assets, amenities, and park lands to identify additional sources of revenue.



PARKS VISION 2030 NEXT STEPS



- November 2021
 - Public Outreach
- Early 2022
 - Draft Plan Prepared
- Mid 2022
 - Board of Supervisors Approval

PROJECT WEBSITE

maricopacountyparks.net/about-us/project-overview

About the Project Video

Public Outreach Feedback Form closes December 10th

www.surveymonkey.com/r/ ParksVision2030Public



Email: maricopacountyparks@maricopa.gov

Questions? Ideas?



Thank you!

Find out more and come visit us!

www.maricopacountyparks.net



www.surveymonkey.com/r/ ParksVision2030Public

