ESTRELLA MOUNTAIN REGIONAL PARK

MASTER PLAN UPDATE – PUBLIC OPEN HOUSE MEETING JANUARY 30, 2016



AGENDA

- Where we have been
- Draft Recommendations
 - A: Minimal Park Improvements
 - B: Maximum Park Improvements
- Concepts and Examples
- Next Steps
- Questions

WHERE WE HAVE BEEN

SUMMARY

TO DATE

- Staff meetings (14)
- Partner/Stakeholder meetings (5)
- Youth outreach (3)
- Parks Commission presentations (4)
- Public Meeting (1)
- Press releases, Social Media, Newsletters (multiple)





DRAFT RECOMMENDATIONS

FOR YOUR CONSIDERATION

THINGS TO REMEMBER

- Based on all feedback, research, data, etc.
- Projects will be phased in individually over multiple years to maximize budgetary resources, build partnerships with other agencies, and to minimize impacts to park operations and resources.
- Site specific plans (including any natural or cultural resource inventories and clearances) and engineering plans may be required for new construction
- All improvements are contingent upon having adequate funding and staffing

PRIORITY LEVEL

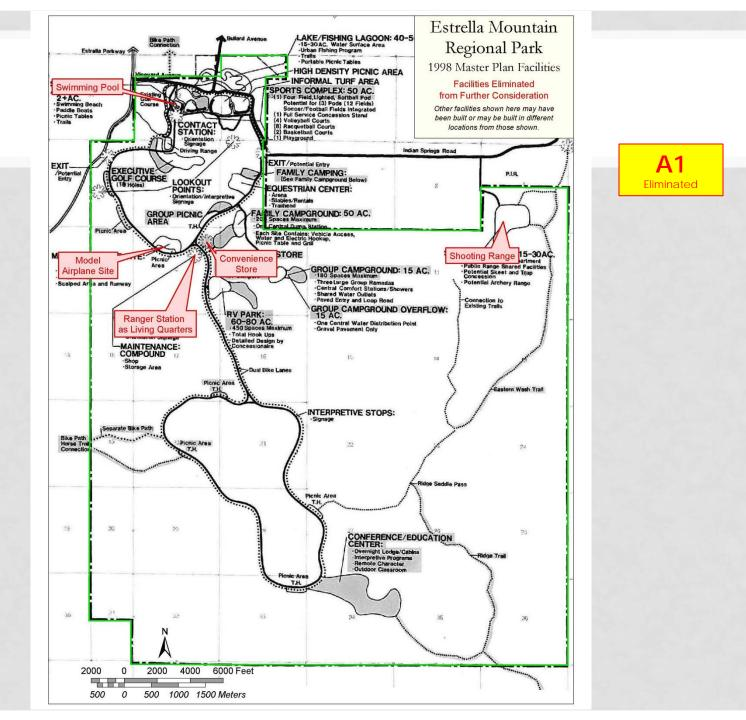
- A timeline for completion is not assigned to any one project, as any one project may be completed as the opportunity presents itself.
- Instead, a priority level was assigned to show which projects may be of a relative greater need than another:
 - <u>High Priority:</u> projects that are in progress; public health or safety issues; resource protection.
 - <u>Medium Priority</u>: important, but not a matter of public health or safety; to indicate a desired level of service across a range of recreation opportunities.
 - <u>Low Priority</u>: desired features; or dependent on long-term partnerships or other considerations.

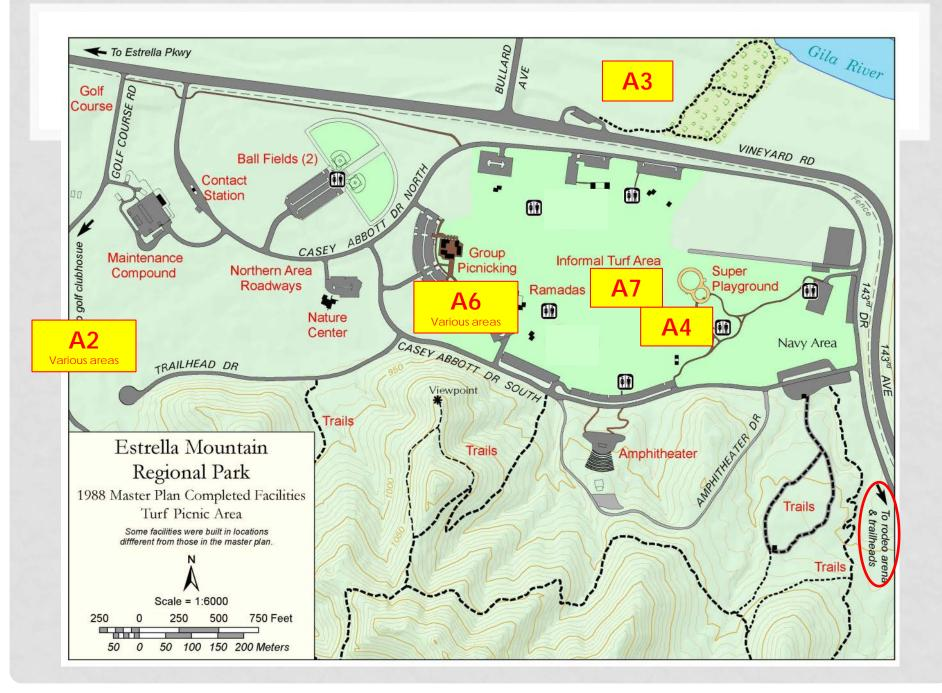
DRAFT ALTERNATIVE A

MINIMAL CHANGES TO 1988 MASTER PLAN

DRAFT ALTERNATIVE A: HIGHLIGHTS

- A1: Remove (X) the convenience store, ranger station living quarters, model airplane site, shooting range, and swimming pool from further consideration or implementation
- A2: Add the wetlands project with the City of Goodyear and BOR
- A3: Add "El Rio" project components in cooperation with City of Goodyear and the Flood Control District of Maricopa County and other associated partners
- A4: Continue the previously planned Super Playground updates, screening the pump station, and routine maintenance throughout the park
- A7: Encourages continued collaboration with its Friends group and park Volunteers and exploring other feasible partnerships





DRAFT ALTERNATIVE B

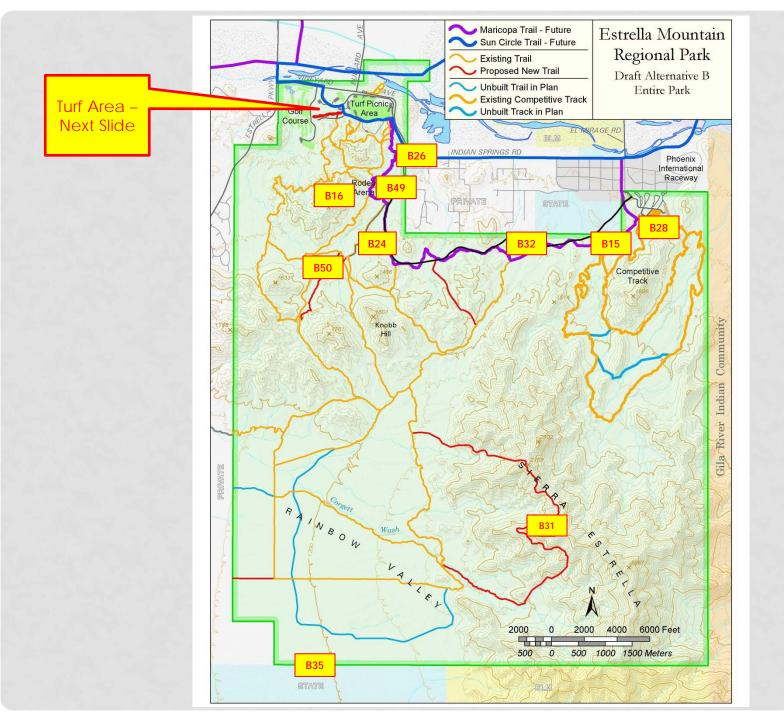
DISTINCTIVE CHANGES TO 1988 MASTER PLAN

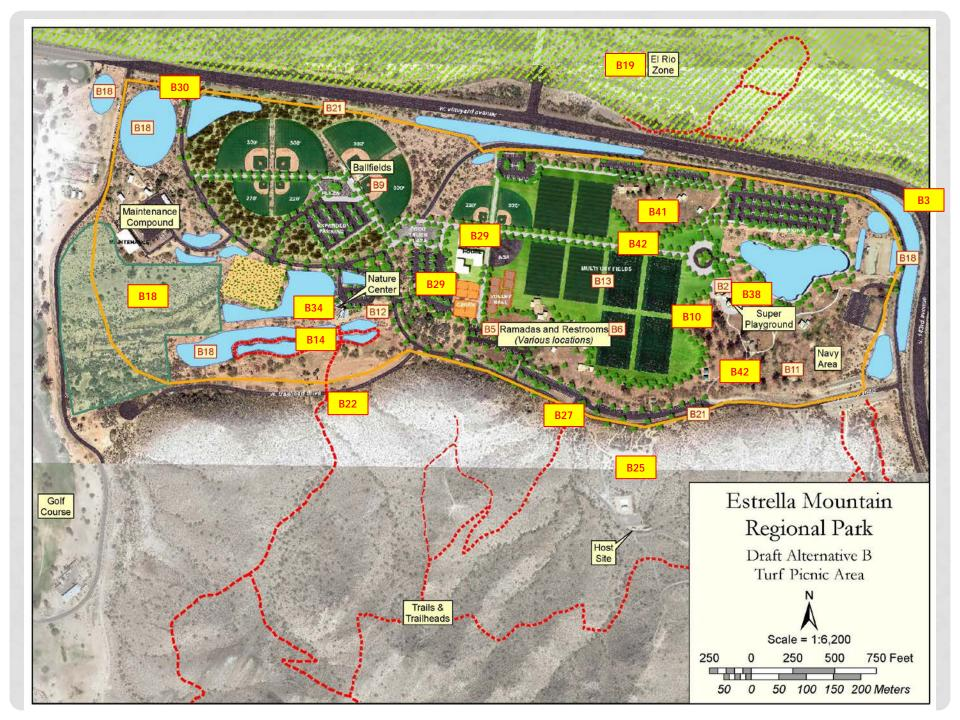
DRAFT ALTERNATIVE B: HIGHLIGHTS

- B2: Continue upgrades at the Super Playground
- B9, B13; Develop approx. 55 acres of multipurpose fields/open space area east of the park entrance that will be partner-operated by Estrella Youth Sports (EYS) and open for public use when not reserved for EYS member teams
- B11: realign Navy Area for enhanced picnicking experience
- B16: Develop a trail with a "view"
- B18: Partner with City of Goodyear and BOR on brine wetlands project

DRAFT ALTERNATIVE B: CON'T

- B49: Divest of the rodeo arena infrastructure and repurpose the area with another recreational activity (such as RV camping)
 - Care shall be taken to incorporate horse rental concessionaire needs and facilities into any redevelopment of this area
- B32: Develop connector trail and/or internal park roadway
- B35: Develop a south park entry point with modest amenities
- B39 B45: Focus on resource protection measures such as returning as much former turf grass not in use for sports fields or near ramadas back to native vegetation to the extent possible. A tree replacement program; additional wildlife studies; and lightscape management are also components of this alternative.

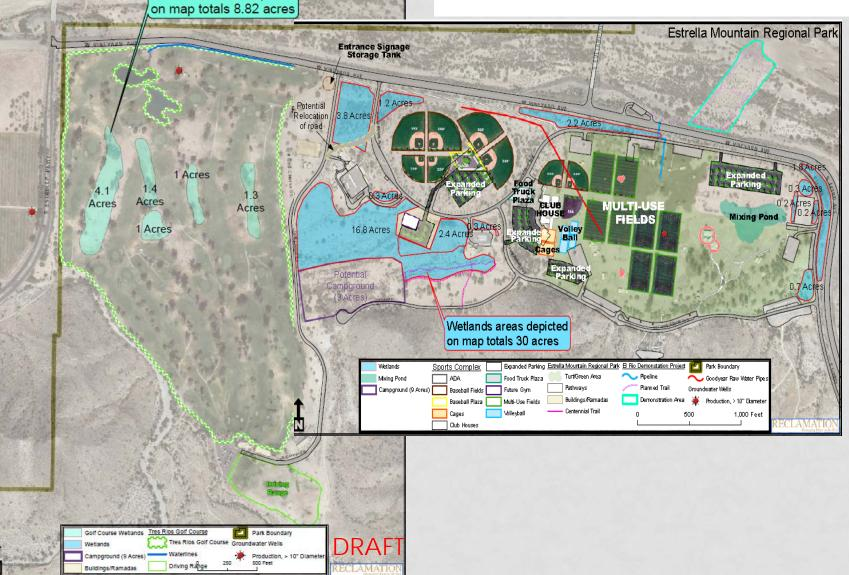




CONCEPTS & EXAMPLES

WHAT THE FUTURE MAY LOOK LIKE

WETLANDS, SPORTS FIELDS



Gila River

Tres Rios Golf Course

Wetlands areas depicted

MULTIPURPOSE FIELD EXAMPLES



Pioneer Community Park (Peoria) 4 soccer / multi-use fields





Maricopa

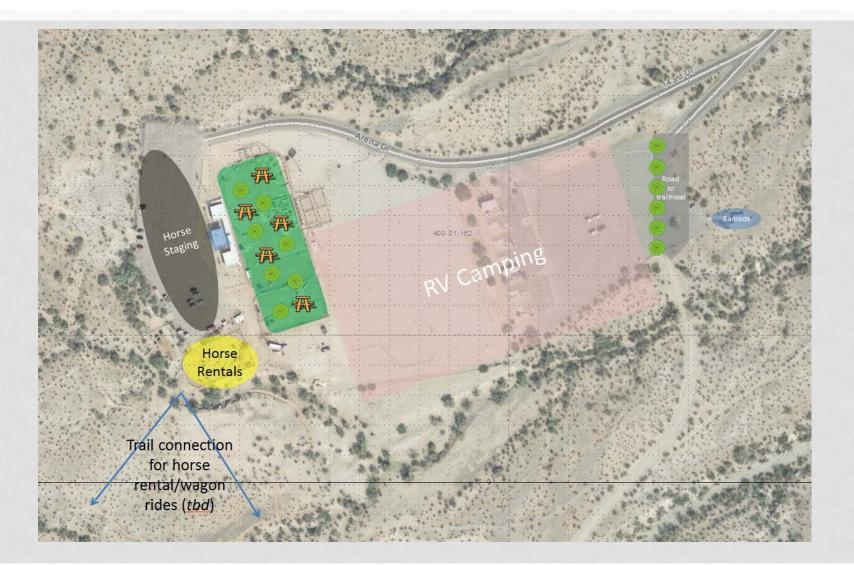


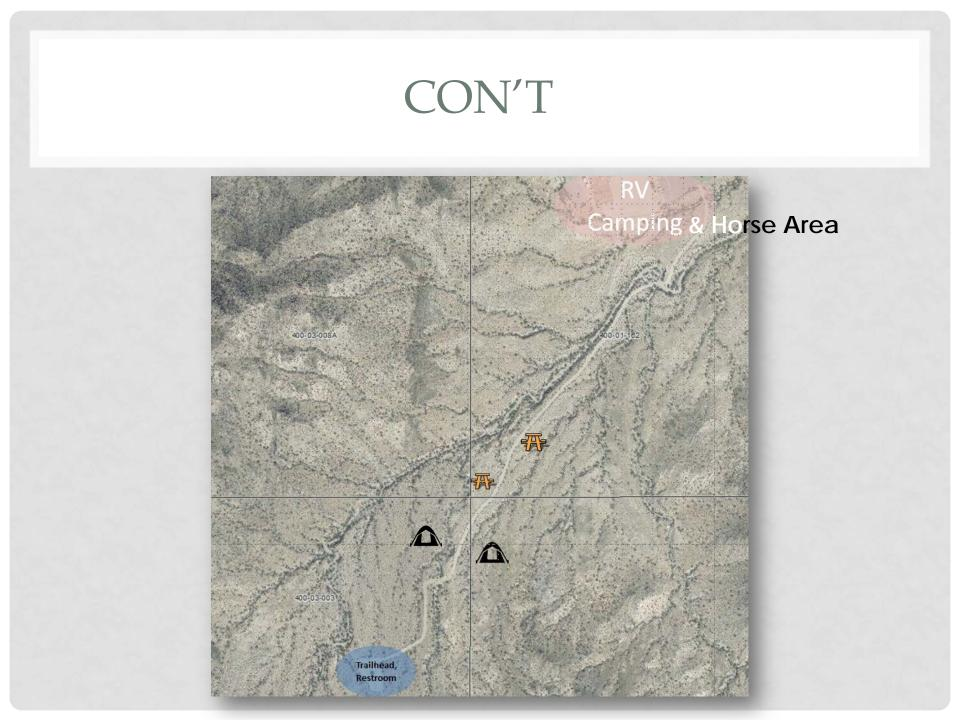
Gilbert

Flagstaff Women's Soccer




RODEO ARENA REDEVELOPMENT





BRINE WETLANDS



"Vertical flow wetlands"

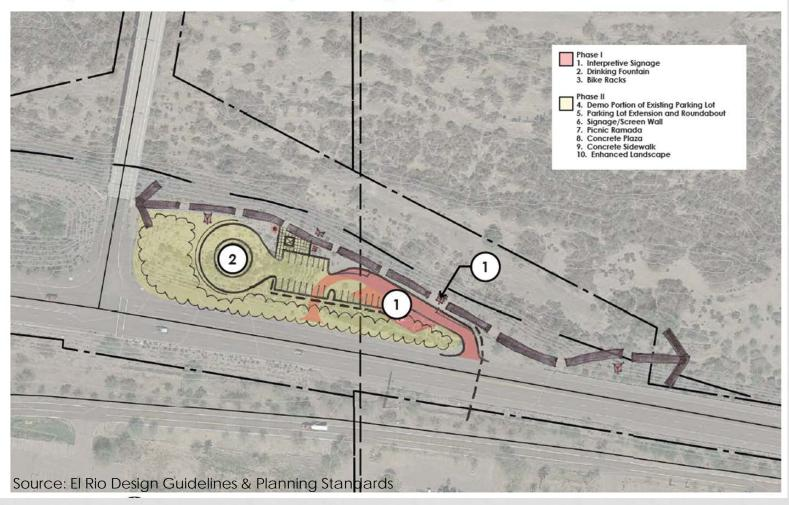
- Goodyear to hire engineer to design 30% plans
- Will treat 1 million gallons per day of brine
- Requires 40 acres and blending pond
- Discharge to Gila River
- To incorporate educational components

WETLANDS: EXAMPLES



EL RIO: GOODYEAR PILOT PROJECT

Goodyear - Preferred Concept, Phasing Diagram



NEXT STEPS

NEXT STEPS

- 30-day open comment period ends February 29, 2016 – open now
 - <u>https://www.surveymonkey.com/r/EstrellaMtnRegionalPark</u> <u>MasterPlanAlternatives</u>
- Request Park Commission recommendation for approval of plan (March 2016)
- Request Board of Supervisor approval/adoption of plan (Mar/Apr 2016)

QUESTIONS?

Leigh Johnson, Park Planner leighjohnson@mail.maricopa.gov

