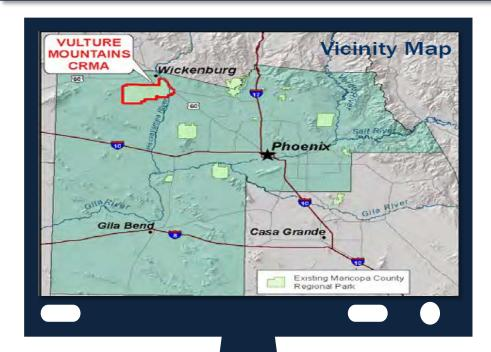


Vulture Mountains Recreation Area

R.J. Cardin, Maricopa County Parks and Recreation Department, Director June 2019

Vulture Mountains Recreation Area Vicinity Map





FROM PHOENIX

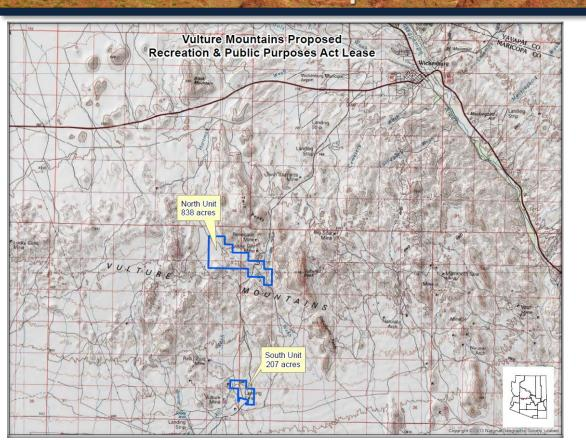
• Roughly 75 miles / 1 hour 20 minutes





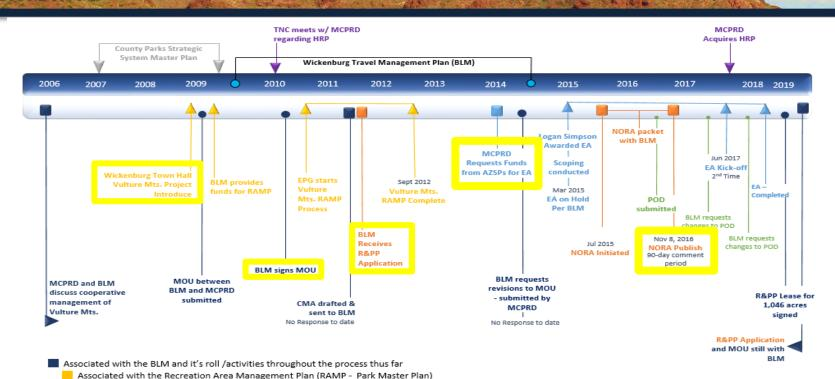


Recreation & Public Purposes Land



R&PP land will be fee regulated providing direct visitor benefits and facilities for what would otherwise not be provided to the public without the presence of a Maricopa County park. All park revenues will be returned for park operations and future improvements.

Vulture Mountains Recreation Area Timeline



Associated with the R&PP Development and Notice of Realty Action (NORA)

Associated with the Plan of Development (POD) for the EA, RAMP, and R&PP Development
Associated with The Nature Conservancy and the Hassayampa River Preserve

Associated with the Environmental Assessment (EA)

Hassayampa River Preserve Partnership Creates Recreation Gem in the Desert



In January 2014, the Nature
Conservancy and Maricopa County's
Parks and Recreation Department
unveiled their cooperative
efforts to include the Hassayampa
River Preserve as part of Vulture
Mountains Recreation Area, including
new site design plans.

Hassayampa River Preserve

Agreement to Donate



In April 2017, the Nature Conservancy agreed to donate two parcels of land and the Maricopa County Board of Supervisors accepted TNC's offer:

- a 65.3 acre parcel of land described in the Agreement as Fee Property (the Visitor's Center and Palm Lake); and
- a 646 acre parcel of land described in the Agreement as "Leased Property" (river corridor and Sonoran Desert upland).

Hassayampa River Preserve



Improvements



Park Projects:

- Facility improvements:
 - Visitor Center new front desk, retail shelving, flooring, window treatments and back porch
 - Building structural repairs, electrical system upgrades, roofing, air-conditioner, and painting
 - New accessible restroom building
- Trails: Signage replaced and improvements made to trails
- Grounds: Picnic area, parking lot, road improvements, fire fuel thinning, and new decorative fencing

Lease Signing March 27, 2019

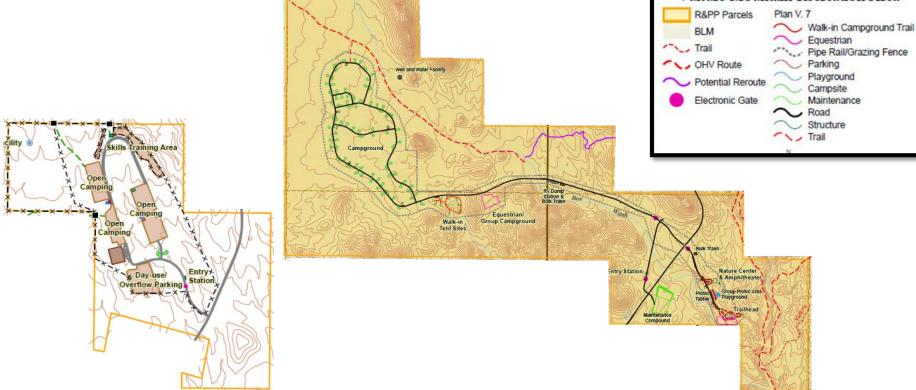
Maricopa County Board of Supervisors and Bureau of Land Management sign lease agreement allowing the Parks and Recreation Department to enter into a Recreation and Public Purposes (R&PP) lease with the BLM Hassayampa Field Office. Under the lease, the Parks Department is responsible for managing approximately 1,046 acres of public lands near Wickenburg, Arizona.



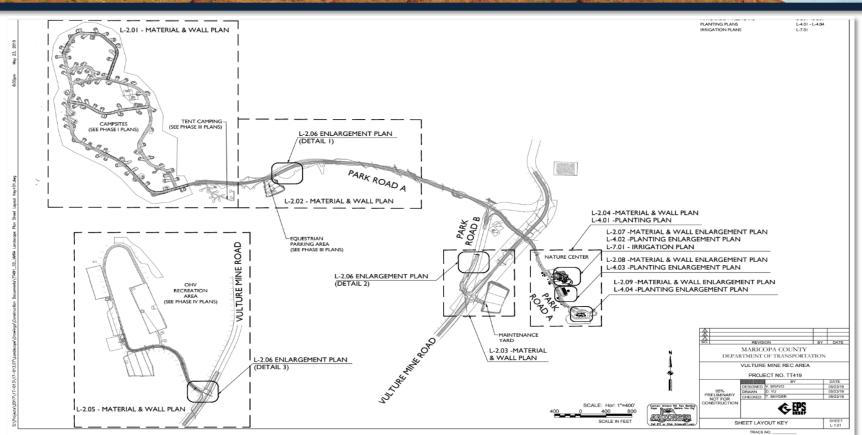
R&PP North and South Parcel Boundaries

Vulture Mountain Recreation Area

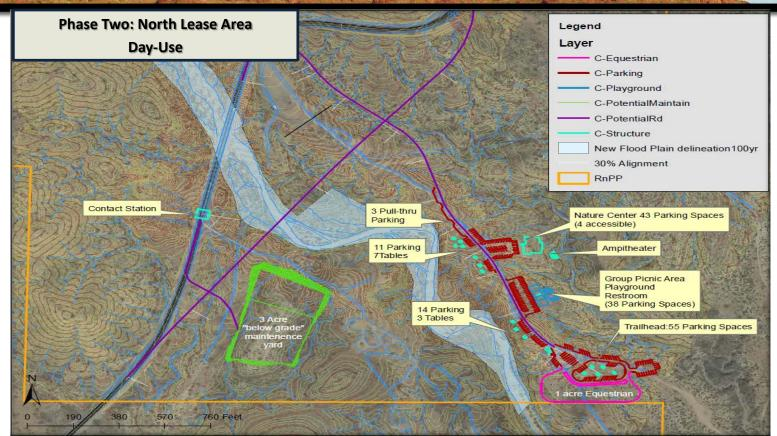
1,046 acres – 13 square miles



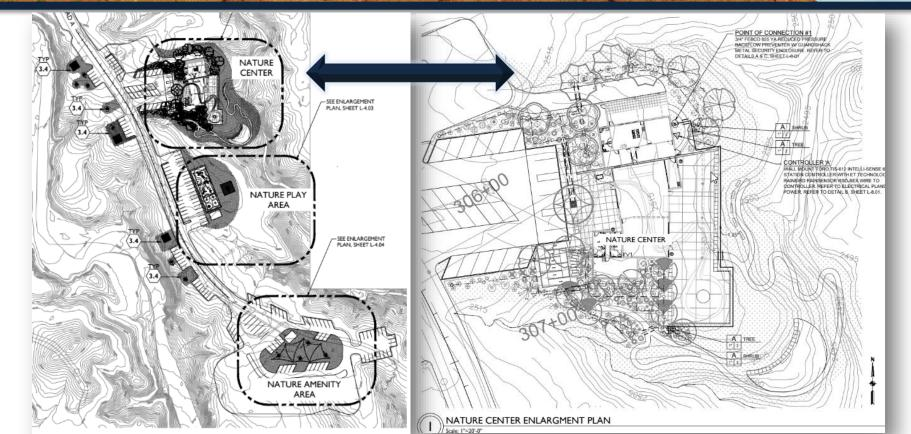
Phase One: North Lease Area County Park Roads and Utility Infrastructure



Phase Two: North Lease Area Day-Use



Phase Two: Day-Use Nature Center Design



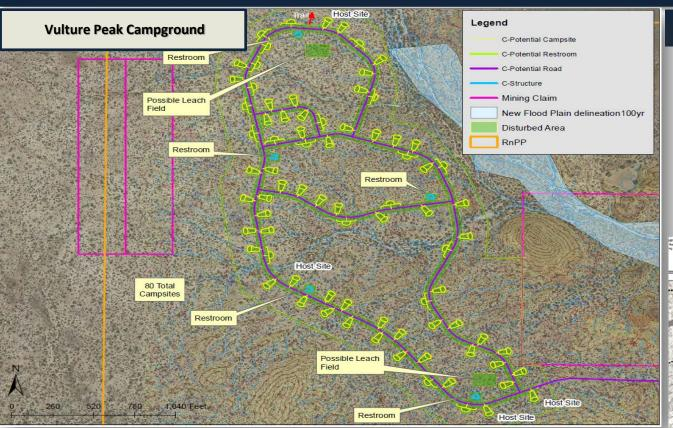
Phase Two: Day-Use Nature Center Front Profile



Phase Two: Day-Use Nature Center Back Patio Profile

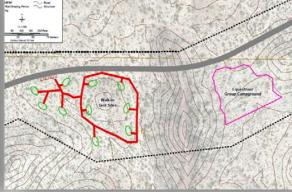


Phase Three: North Lease Area Campground



USEAGE

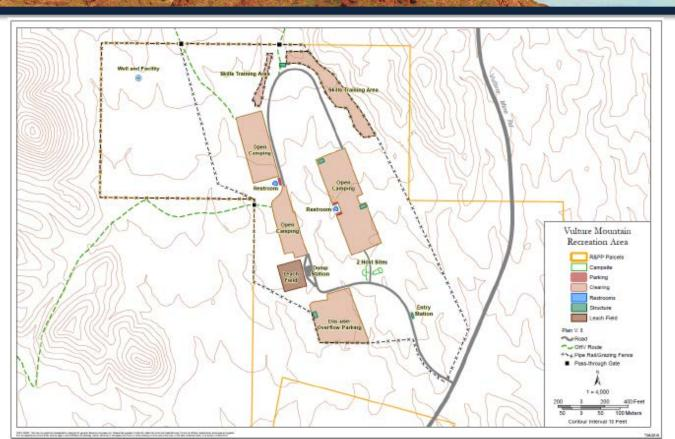
- Vulture Peak Campground
- Tent camping
- Equestrian and group camp area



Phase Four: South Lease Aream

OHV Trailhead, Staging & Group Camp

- Formalized access road
- Group camping
- Picnicking
- Training and staging areas for OHV's
- Host sites



Updates...

- EA completed February 2019
- R&PP Lease Granted April 2019
- 95% Plan Development summer 2019
- 100% Plan Development / CD's for Park and Roadway Design (MCDOT/EPS)
 Fall 2019
- Tentative Vulture Mine Road and Park Road(s) construction to start July 2020 (FY21)
 - Phase One Roadway(s) and park utility infrastructure

